
Biological Report 82 (11.3 1)
April, 1985

TR EL-82-4

Species Profiles: Life Histories and Environmental Requirements of Coastal Fishes and Invertebrates (Gulf of Mexico)

COMMON RANGIA



QL 155 .S63 no.82-11.31

Fish and Wildlife Service

Coastal Ecology Group Waterways Experiment Station

U.S. Department of the Interior

U.S. Army Corps of Engineers

National Wetlands Research Center NASA - SHOW! Computer Complex 1010 Gause Boulevard Slidell, LA 70458

This is one of the first reports to be published in the new "Biological Report" series. This technical report series, published by the Research and Development branch of the U.S. Fish and Wildlife Service, replaces the "FWS/OBS" series published from 1976 to September 1984. The Biological Report series is designed for the rapid publication of reports with an application orientation, and it continues the focus of the FWS/OBS series on resource management issues and fish and wildlife needs.

Species Profiles: Life Histories and Environmental Requirements of Coastal Fisheries and Invertebrates (Gulf of Mexico)

COMMON RANGIA

bу

Mark W LaSalle and Armando A. de la Cruz Department of Biological Sciences P.O. Drawer GY Mississippi State University Mississippi State, MS 39762

Project Officer
John Parsons
National Coastal Ecosystems Team
U.S. Fish and Wildlife Service
1010 Gause Boulevard
Slidell, LA 70458

Performed for

Coastal Ecology Group Waterways Experiment Station U.S. Army Corps of Engineers Vicksburg, MS 39180

and

National Coastal Ecosystems Team Division of Biological Services Research and Development Fish and Wildlife Service U.S. Department of the Interior Washington, DC 20240

This series should be referenced as follows:

U.S. Fish and Wildlife Service. 1983-19 . Species profiles: life histories and environmental requirements of coastal fishes and invertebrates. U.S. Fish Wildl. Serv. Biol. Rep. 82(11). U.S. Army Corps of Engineers, TR EL-82-4.

This profile should be cited as follows:

LaSalle, MW, and A.A. de la Cruz. 1985. Species profiles: life histories and environmental requirements of coastal fishes and invertebrates (Gulf of Mexico)
-- common rangia. U.S. Fish Wildl. Serv. Biol. Rep. 82(11.31). U.S. Army Corps of Engineers, TR EL-82-4. 16 pp.

PREFACE

This species profile is one of a series on coastal aquatic organisms, principally fish, of sport, commercial, or ecological importance. The profiles are designed to provide coastal managers, engineers, and biologists with a brief comprehensive sketch of the biological characteristics and environmental requirements of the species and to describe how populations of the species may be expected to react to environmental changes caused by coastal development. Each profile has sections on taxonomy, life history, ecological role, environmental requirements, and economic importance, if applicable. A three-ring binder is used for this series so that new profiles can be added as they are prepared. This project is jointly planned and financed by the U.S. Army Corps of Engineers and the U.S. Fish and Wildlife Service.

Suggestions or questions regarding this report should be directed to one of the following addresses.

Information Transfer Specialist National Coastal Ecosystems Team U.S. Fish and Wildlife Service NASA-Slide11 Computer Complex 1010 Gause Boulevard Slide11, LA 70458

or

U.S. Army Engineer Waterways Experiment Station Attention: WESER-C Post Office Box 631 Vicksburg, MS 39180

CONVERSION TABLE

Metric to U.S. Customary

	METRIC to U.S. Custon	<u>игу</u>
<u>Multiply</u>	<u>By</u>	<u>To Obtain</u>
millimeters (mm)	0. 03937	inches
centineters (cm)	0. 3937	inches
meters (m)	3. 281	feet
kiloneters (km)	0. 6214	ni l es
square meters (m²) square kilometers (km²)	10. 76	square feet
square kilone ters (km²)	0. 3861	square miles
hectares (ha)	2. 471	acres
liters (1)	0. 2642	gallons
cubic meters (m³)	35. 31	cubic feet
cubic neters	0. 0008110	acre- feet
milligrams (ng)	0. 00003527	ounces
grans (g)	0. 03527	ounces
ki lograns (kg)	2. 205	pound <u>s</u>
metric tons (t)	2205.0	pounds
metric tons	1. 102	short tons
kilocalories (kcal)	3. 968	British thermal units
Celsius degrees	1.8(°C) + 32	Fahrenheit degrees
	U.S. Customary to Met	<u>ric</u>
inches	25. 40	millineters
inches	2. 54	centimeters
feet (ft)	0. 3048	meters
fathoms	1. 829	meters
miles (mi)	1. 609	kilometers
nautical miles (mi)	1. 852	ki l oneters
square feet (ft ²)	0.0929	square meters
acres	0. 4047	hectares
square miles (mi')	2. 590	square kilometers
gallons (gal)	3. 785	liters
cubic feet (ft ³)	0. 02831	cubic meters
acre-feet	1233. 0	cubic meters
ounces (OZ)	28. 35	grans
pounds (1b)	0. 4536	ki l ograns
short tons (ton)	0. 9072	metric tons
British thermal units (Btu)	0. 2520	kilocalories

Fahrenheit degrees

0.5556(°F - **32**) **Celsius degrees**

CONTENTS

REFACE						• • • • •	
MINIMATOR INCIDED					• • • • •		
CKNOWLEDGMENTS	• • • • • •	• • • • •	• • • • •	• • • • •	• • • • •		• • • •
DMENCLATURE/TAXONOMY/RANGE							
DRPHOLOGY/IDENTIFICATION AIDS							
EASONS FOR INCLUSION IN SERIES							
IFE HISTORY							
Spawning							
Larvae and Postlarvae							
Adult Activity and Feeding							
Life Span							
ROWTH CHARACTERISTICS							
Growth Rate							
Size							
HE FISHERY							
COLOGICAL ROLE							
Trophic Level					• • • • •		
Predators and Parasites							
Competitors	• • • • •	• • • • •				• • • • •	
Spatial Distribution	• • • • •	• • • • •				• • • • •	-
Density						• • • • •	-
NVIRONMENTAL REQUIREMENTS	• • • • •						
Temperature	• • • • •						
Salinity	• • • • •						-
Tenperature and Salinity .	• • • • •					• • • • •	-
Oxygen	• • • • •	• • • • •					•
Substrate		•					
Depth Effects of Pollution		• • • • •				. 	

ACKNOWLEDGMENTS

We thank Dr. Courtney T. Hackney, University of North Carolina at Wilmington and Dr. H. Dickson Hoese, University of Southwestern Louisiana, for their critical reviews of the manuscript; T. Dale Bishop and Darryl R. Clark for information and help with the literature search; Mark F. Godcharles, Jake M Valentine, and personnel of the Alabama State Docks Department and the U.S. Army Corps of Engineers, Mobile District, for providing comments and unpublished reports; Jeanne J. Hartley for her illustration of rangia; and Dr. Robert J. Muncy, Betty Muncy, and Cindy Mills for help in the preparation of the nanuscript.

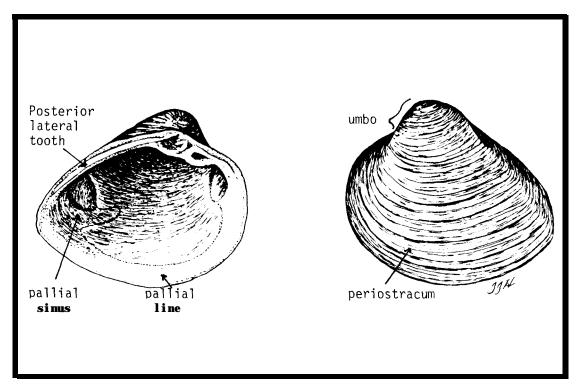


Figure 1. Common rangia.

COMMON RANGIA

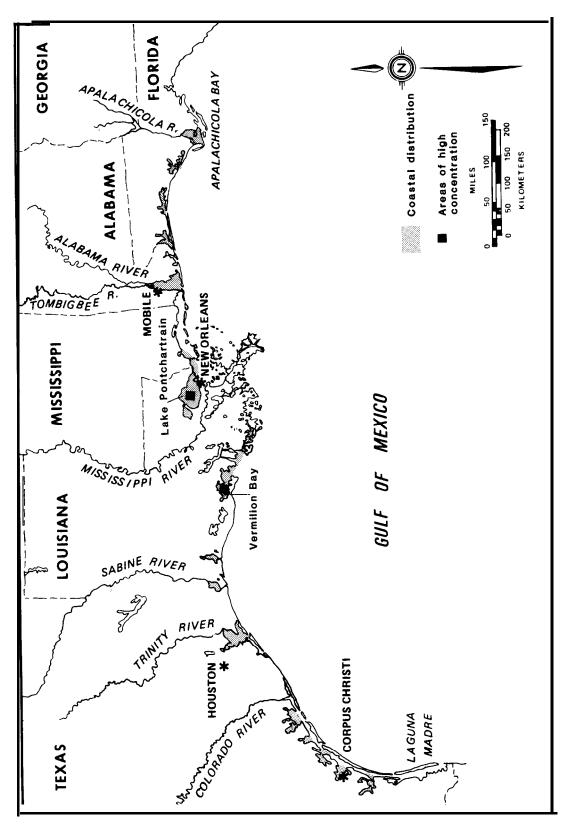
NOMENCLATURE/TAXONOMY/RANGE

Scientific	name		R	langia
cuneata	(Gray) (F	igure 1	.)	
Preferred	comon n	ane	C	omon
rangi a	(Andrews	1971;	Fotheri	nghan
and Bru	nenn e i ster	1975)		_
Other com	on names.		Bra	ckish
water	clam, Lo	ui si ana	road	clan
Class	· · · · · · · · · ·		Mol	lusca
Order	<i></i>	Eulan	nellibra	nchia
Family				
J				

Geographic range: The common rangia is found along the Gulf of Mexico coast (Figure 2) from northwest Florida to Laguna de Terminos, Campeche, Mexico (Dall 1894; Andrews 1971; Ruiz 1975), and along the Atlantic coast as far north as Maryland (Pfitzenneyer and Drobeck 1964; Gallagher and Wells 1969; Hopkins and Andrews 1970) and

New Jersey (Woodburn 1962). Before 1956, living common rangia had not been collected along the Atlantic coast (Wells 1961) probably because earlier sampling in brackish water areas had been inadequate. Common rangia inhabit low salinity (0 to 18 ppt) estuarine habitats (Parker 1966; Christmas 1973; Hopkins et al. 1973; Swingle and Bland 1974).

Geologically, the common rangia has been found in Pliocene deposits in the Carolinas and Florida and in Pleistocene deposits in Chesapeake Bay and the Potomac River, the Carolinas, Florida, the entire north coast of the Gulf of Mexico (Figure 2), and the north coast of South America (Conrad 1840; Dall 1894; Mury 1920; Richards 1939).



Distribution of common rangla along the northern coast of the buil of review. Figure 2.

MORPHOLOGY/IDENTIFICATION AIDS

following description of common rangia is taken from Abbott and Andrews (1971, 1981). Adults range from 2.5 to 6.0 cm in The valves are obliquely ovate. thick, and heavy (Figure 1). The exterior of the shell is covered strong, rather periostracum that ranges from light brown to grayish brown to black. The unbones are proninent and are near the The shell interior is anterior end. glossy white with a blue-gray tinge. The pallial sinus is small but distinct. The posterior lateral tooth is long (Figure 1). **Dal 1** (1894) mentions that most of the variability in form is related to the differences in the height of the unbones and the shape of the posterior margin of the shell. Rangia cuneata var. nasutus 1894)s belied to be a (Dal 1 rostrate form of R. cuneata (Abbott 1954) and may be confused with a closely related species. the brown rangi a (Rangi a flexuosa [Conrad]). The brown rangia is 2.5 to 4.0 cm long resembles an elongate rangia; however, brown rangia can be easily separated from common rangia by the short posterior lateral tooth and the nondistinct pallial sinus. Brown rangia is found from Louisiana to Texas and Vera Cruz, Mexico (Andrews 1971), but is much less common than the common rangia.

REASONS FOR INCLUSION IN SERIES

The common rangia is an important component of estuarine ecosystems (Parker 1959; Odum 1967: Odum and Copeland **1969**; Copeland **et al.** 1974) accounting, for example, for nearly 95% of the benthic biomass in the James River Estuary, Virginia (Cain 1975). In low salinity estuarine areas common rangia functions as a link between primary producers and secondary consumers. As a non-selective filter feeder, rangia transforms large quantities of plant detritus and phytoplankton into clam biomass (Darnell 1958; Olsen 1972,

1973, 1976a; Hoese 1973). In turn, this biomass is consumed by fishes, crustaceans, and ducks (Suttkus et al. 1954; Darnell 1958; Gunter and Shell 1958; Harnon 1962; North Carolina Bureau of Sport Fisheries and Wildlife 1965; O'Heeron 1966; Cain 1972; Tarver and Dugas 1973). The shells provide hard substrate for epifaunal attachment (Hoese 1973).

The common rangia was a food item of prehistoric Indians (McIntire 1958) and it is still occasionally canned and eaten in New Jersey, Texas, North and Mexico (Singley 1893; Woodburn 1962: Wass and Haven 1970: Department of Commerce 1971). Economically, common rangia is more important as a source of shells for road building and in the manufacture of many industrial products (Tarver and Dugas 1973; Swingle and Bland 1974; Arndt 1976). Much of this shell material is from buried dredged deposits in estuaries.

LIFE HISTORY

Spawni ng

reproductive The cycle environmental conditions necessary for spawni ng are well known for common rangi a. The reproductive cycle was studi ed in Louisiana by Fairbanks (1963), in Virginia by Cain (1975), in Florida by Olsen (1976b), and in Mexico by Campeche, Rogers **Garcia-Cubas** (1981). Most rangia spawned from March to May and from late summer to November in Louisiana and from February to June and September to November in Mexico. In **both** areas. spawning may be continuous.

In Virginia, gametogenesis began in early April and continued throughout the summer; gametes were ripe from May through November. Gametogenesis was initiated when water temperature rose to $15\,^\circ\text{C}$, and spawning was initiated by a rapid increase or decrease in salinity (Cain 1975). In upstream areas of the James River,

Virginia, clams required a salinity increase of about 5 ppt associated with reduced freshwater output, but in downstream areas they required a salinity decrease of about 10 to 15 ppt associated with increased freshwater output. Spawning peaked at 5 ppt in fall. In Florida, ripe gametes and spawning were reported from July through November; spawning peaked in September. Temperature and salinity increases were suspected of triggering spawning (Olsen 1976b).

In spawning, common rangia release gametes directly into the water. ratios were reported to be near 1:1 in Louisiana (Fairbanks 1963) and Mexico (Rogers and Garcia-Cubas 1981), but females outnumbered males in Virginia (Cain 1972). The incidence of hermaphroditism in this clam was reported to be 0.1% in Mexico (Rogers and Garcia-Cubas 1981) and 2.1% in Florida (Olsen The minimum length of mature in Lake Pontchartrain, Louisiana, was 24 mm (Fairbanks 1963). From data on annual growth increments, Fairbanks (1963) inferred that a clam could reach minimum length in 2 to 3 In the James River, Virginia, Cain (1972) reported that gonads were nature in clans as snall as 14 mm, which were probably class in their second year of life.

No fecundity data are available on common rangia.

Larvae and Postlarvae

The early stages of development of common rangia were studied in Louisiana by Fairbanks (1963) and in Virginia by Fairbanks reported Chanley (1965). that the average diameter of eggs was about Ciliated 69 pm blastula developed 8.5 (h) hours after fertilization, a pelagic trochophore at 26.3 h, and a veliger at 34.3 h (93 μm in mean diameter). In Virginia, Chanley reported that shelled larvae appeared within 24 h after fertiliza-The length of different life stages were as follows:

straight-hinged larvae 0.75 to 130 pm unbowed larvae 120 to 175 pm and pediveligers (metamorphosed) 160 to 175 pm Pediveligers began to settle, lose the velum, and attain gills at 175 to 180 pm Metamorphosis began after 7 days (Chanley 1965).

Most settling of larvae in the River. Virginia, took place between September and March when the animals were 230 to 500 pm long and averaged 300 pm (Cain 1975). A second settling period occurred in midsummer. Tn Lake Pontchartrain. Loui și ana. Fairbanks (1963) collected juveniles as small as 375 pm while Hoese (1973) observed several small clams (< 1 mm long) attached to a hydroid colony.

How the juvenile rangia disperse is uncertain. They may be transported to upstream areas in the more saline bottom water in an incoming tide, or by swimming during low flow or both (Cain 1975). Fairbanks (1963) reported that larvae were capable of selecting substrate for setting and preferred substrates high in organic content.

Adult Activity and Feeding

Common rangia move little after settling. Fairbanks (1963) observed little novement of clams in aquaria. Sikora et al. (1981) suggested that rangia are capable only of vertical novement in the sediment. Olsen (1973) reported that clams did not nove in aquaria over a 4-month period even when given a choice of substrates.

Feeding of common rangia is controlled by gill palp articulations and ciliary currents over the gills (Olsen 1972). The animal extrudes pseudofeces from the mantle cavity, through the inhalant siphon when the valves are quickly closed.

Life Span

The life span of the common rangia has not been confirmed. If one relates the mean length (about 40 mm) of rangia collected in Louisiana (Table 1), to estimates of growth rate (Fairbanks 1963; Wolfe and Petteway 1968), the average life span is about 4 to 5 years. A clam of the maximum expected length of 75 mm reported by Wolfe and Petteway (1968) in Chesapeake Bay, would be 10 years old. Hopkins et al. (1973) estimated a maximum life span of 15 years.

GROWTH CHARACTERISTICS

Growth Rate

Annual growth increments of common rangia in the Gulf of Mexico are reported to vary from 0 to 20 mm (Fairbanks 1963; Gooch 1971; Tarver and Dugas 1973). Annual growth increments, estimated for the first 3 years of life for two populations in Lake Pontchartrain, Louisiana, were 15 to 20

mm. 5 to 9 mm, and 4 to 5 mm. respectively (Fairbanks 1963). mean height data for clams collected in Lake Pontchartrain, Tarver and Dugas (1973) reported as much as 7.2 mm growth in a Z-month period. This rapid growth appeared to be related to warm temperatures. Annual growth rates have been reported to range from 0 to 9.7 mm for Vermilion Bay, Louisiana (Gooch 1971) and to be 3 mm in Trinity Bay, Texas (Bedinger 1974). Wolfe and $(\bar{1}968)$ Petteway calculated following von Bertalanffy growth curve for a common rangia population in the Trent River, North Carolina: $\mathbf{L} = 75.62$ (1-0.995 e^{-0.0193t}).. The largest largest predicted length of 75.6 mm represent 10 years of growth.

Size

Maximum length reported was 94 mm for a common rangia from Grand Gosier Island, Louisiana (H.D. Hoese, Univ.

Table 1. Range of lengths (nm) or heights (nm) of common rangia examined in four areas of Louisiana.

Area	Length	Height	References
Lake Pontchartrain, LA	38-42 (adults)		Fairbanks
	1-8 (juveniles)		(1963)
		28	Tarver (1972)
		28- 44	Tarver & Dugas (1973)
Lake Maurepas, LA		26	Tarver (1972)
		25- 27	Tarver & Dugas (1973)
Vermilion Bay, LA	31-61		Gooch (1971)
Sabine Lake - Atchafalaya Bay, LA	28 - 57		Hoese (1973)

Southwestern La.; pers. comm.). Mean sizes (length, anterior to posterior; unbo to ventral height, margin) reported from other Louisiana estuaries are shown in Table 1. Parker (1960) and Hoese (1973) reported that the largest clans were found in the lower salinity areas of estuaries, whereas, Tarver and Dugas (1973) found that clam size increased with salinity. Virginia, Cain (1972) noted that clams living in sand were typically larger than those living in mud.

THE FISHERY

The foremost commercial value of common rangia is in the use of fossil shells for road building material, and as a source of oyster cultch, calcium carbonate for the manufacture of glass, chemicals, chicken and cattle feed, wallboard, and agricultural line (Tarver and Dugas 1973; Swingle and Bland 1974; Arndt 1976). Clam shells harvested by large commercial hydraulic dredges. By far the largest concentrations of living class along the Louisiana coast. The minimum standing crop of clans estimated to be between the Atchafalaya River and Sabine Lake, Louisiana, was between 24 billion and 48 billion clams (Hoese 1973). Because of the relatively slow growth rate of rangia, Hoese (1973) suggested that no nore than 5% of the living clam population should be annually if harvested current production of fossil shells is to be however, at an annual maintained: recruitment of 5% (Fairbanks 1963) the shell deposits in estimated Pontchartrain would be nearly exhausted in 35 years; at 3% Tarver and Dugas (1973) estimated depletion in 18 years.

The potential sources of common rangia shell along the gulf coast have been listed by Arndt (1976). In Texas, shell occurs in the upper reaches of San Antonio Bay, Nueces and Lavaca Bays, Galveston Bay, Trinity Bay, and Sabine Lake. In Louisiana, deposits

extend from Point au Fer (Atchafalaya Bay) west to the Texas border, Calcasieu and Sabine Lakes, and Lake Pontchartrain. In Mssissippi, clams live in the Pearl River Estuary and Mssissippi Sound; in Alabam, in upper Mobile Bay; and in Florida in Choctawhatchee Bay, Tampa Bay, the Caloosahatchie River (Arndt 1976), and the upper reaches of Charlotte Harbor (Woodburn 1962).

The Louisiana Wildlife Fisheries Commission (1968) estimated a statewide production of about 5 million cubic yards of clam shell in 1968 compared with 300,000 cubic yards mi d- 1930' s. annually in the maximum annual harvest of shell in the gulf States was 21.2 million tons in 1967 compared with 468,000 tons in 1912 (Arndt 1976). Of the material dredged in 1967, an estimated 12.2 million tons used in construction and remainder for road base, asphalt fill, poultry grit, cattle roughage, filter material, and whiting (pignent).

Native **Americans** used common rangia as food, as evidenced from shell deposits in Indian middens along the gulf coast (Singley 1893; McIntire The canning of rangia in Texas under the name of "little neck clans" by the Givens Oyster Company was reported by Singley (1893). Rangi a were also canned at Cape May, New Jersey (Woodburn 1962) and in North Carolina (U.S. Department of Commerce 1971). Rangia have been collected and consumed from the Potomac Creek of the Potomc River, Maryland (Pfitzenneyer and Drobeck 1964), to Mexico where Wass and Haven (1970) reported that this clam was served with rice as "Paella a valencianna" in restaurants. potential use of this clam as food, however, is limited by severely contamination of large sources by pollution (Christmas 1973; Swingle and Bland 1974). Rangia are also used as bait for blue crabs (Godcharles and Jaap 1973).

ECOLOGICAL ROLE

Trophic **Level**

Compn rangi a serve to link producers primary and secondary consumers in estuarine areas. Rangi a non-selective filter feeders (Darnell 1958; Olsen 1976a) ingesting large quantities of detritus phytoplankton. Darnell (1958) reported gut contents contained unidentifiable detritus, 10% sand, 17% (possibly Anabaena or Microcystis) as well as traces of diatoms, toraminifera, and vascular plant material. Olsen (1976a) reported 48 species of phytopl ankton stonach contents of common rangia, although a large portion of material ingested was detritus (46 to 81%, depending on tidal conditions).

Predators and Parasites

Common rangia are preyed upon by fish, crustaceans, nollusks, and ducks (Table 2; Suttkus et al. 1954; Darnell 1958; Gunter and Shell 1958; Harnon 1962; North Carolina Bureau of Sport Fisheries and Wildlife 1965; O'Heeron Cain 1972; Tarver and Dugas In addition, moon shell snails (Polinices spp.) may be predators as suggested by drill holes in rangia shells (Hoese 1973). Common rangia are abundant in the diets of blue catfish, black drum freshwater drum spot. river shrimp, and blue crab in Lake Pontchartrain, Louisiana (Darnell 1958, The smaller rangi a subjected to the greatest predation Clams as large as 40 mm (length or height), however, are eaten by fishes such as sheepshead and black drum (Darnell 1958; Tarver and Dugas A potential group of predators not mentioned by the above authors are the ctenophores (i.e., Memioposis) which sometime appear in tremendous numbers at certain times of the year (MW LaSalle, pers. observ.). Ctenophores can cause mass mortality of larvae if coincidental with rangia spawning.

The common rangia is parasitized by larvae of fellodistomatid trematodes (Fairbanks 1963). Cercariae and sporocysts of this parasite are found in the gonadal tissue, giving it an orange coloration and effecting castration. Only large class are infected.

Competitors

Potential competitors of common rangia may be reduced by the wide range of salinities tolerated by this 1967). cl am (Odum Polymesoda carol i ni ana has feeding habi ts identical to those of rangia (Olsen 1976a). but is spatially separated from rangia; it is found primarily in intertidal areas or in small numbers in the shallow nearshore subtidal **areas.** In contrast, rangia live largely in the subtidal zone. potential competitors apparently not adapted to fluctuating salinities.

Spatial Distribution

rangi a primarily Common are restricted to low salinity (< 19 ppt) estuaries (Maury 1920; **Pulley 1952**; Parker 1955, 1956, 1960; More 1961; Parker 1966; Odum 1967; Christmas 1973; Hoese 1973; Hopkins 1970; Hopkins et Swingle and Bland 1974). 1973: Rangia have been reported from areas as far as 25 miles upstream in delta rivers (Swingle and Bland 1974), but most prefer salinities of 5 to 15 ppt. Tarver and Dugas (1973) found that concentrations of class were highest adjacent to a potential source of fresh or salt water, which may be related to the need for salinity shock required spawni ng (Cain 1973). for Concentrations of clans were greatest the periphery of Pontchartrain and Lake Maurepas (Tarver **1972**; Dugas **et al. 1974**). **Dispersion** of adult clams is commonly clumped

Table 2. Reported predators of adult and juvenile common rangia.

Species/common name	Adults	Juveniles (<5 mm)	References
Aythya affinis lesser scaup duck		X	4,5
m m greater scaup duck		X	5
Aythya collaris ring-necked duck		X	5
Anasubripes American black duck		X	5 5 5 2 1,2
Anas platyrhynchos mallard		X	5
Oxyura jamaicensis ruddy duck		X	5
Dasyatis sabina Atlantic stingray		Χ	2
Lepisosteus productus spotted gar		Χ	1.2
Lepisosteus spatula alligator gar		X	1,2
Lepisosteus osseus northern longnose gar		X	1,2
Dorosom cepedianum gizzard shad		X	1,2
Anchoa mitchilli southern bay anchovy		X	$\bar{1}, \bar{2}$
Arius felis sea catfish		X	1,2
Ictalurus furcatus blue catfish		X	1,2,3
Aplodinotus grunniens freshwater drum		X	1,2
Leiostomus xanthurus spot		X	1,2
Micropogonias undulatus Atlantic croaker	r	X	1,2
Pogonias cromiss black drum	X	-	1,2
Anchosangus probatocephalus sheepshead	•	X	1,2
Archosargus probatocephalus sheepshead Lagodon rhomboides pinfish		X	2
Paralichthys lethostign southern flounder		X	1,2
Cynoscion arenarius sand seatrout		X	1
Chasnodes bosquianus striped blenny		X	7
Penaeus setiferus white shrimp		X	ί,2
Macrobrachium ohione river shrinp		X	2
Callinectes saw- blue crab	X	X	1 2,7
Rhithropanopeus harrisii mud crab	Α.	X	7'
The boundary overton drill	X	А	6
Thais haemstom oyster drill	X X		8
Polinices spp noon shell (possible)	A		ð

References: (1) Suttkus et al. (1954); (2) Darnell (1958); (3) Gunter and Shell (1958); (4) Harmon (1962); (5) North Carolina Bureau of Sport Fisheries and Wildlife (1965); (6) 0'Heeron (1966); (7) Cain (1972); (8) Hoese (1973)

whereas juveniles may be distributed nore uniformly (Fairbanks 1963).

Density

The density of clams varies greatly (for reasons discussed later). The highest density of adult clams was

 $818/m^2$ in Lake Maurepas, Louisiana (Tarver and Dugas 1973), and $238/m^2$ in Vermilion Bay, Louisiana. Average density of clams from shallow water areas between the Atchaf laya River and Sabine Lake was $11.1/m^4$ for adults, 144/m for juvenile clams > 10 mm and $28/m^2$ for juvenile clams < 10 mm (Hoese 1973). Densities as high as

 $129/m^2$ were reported in Texas bays (Odum 1967). A mean density of $250/m^2$ was reported in the Nueces River, Texas (Hopkins and Andrews 1970). In Lake Pontchartrain, Louisiana, nean densities ranged from 2.7 to $31/m^2$ for large clans and 1807 to $1888/m^2$ for juveniles (Fairbanks 1963).

ENVIRONMENTAL REQUIREMENTS

A combination of low salinity, high turbidity, and a substrate of sand, mid, and vegetation appears to be the most favorable habitat for the common rangia (Tarver 1972). This clam may be one of the few freshwater clams to become established in brackish water (Ladd 1951). Conversely, Remane and Schlieper (1971) considered common rangia as belonging to a marine group that has become adapted to brackish water.

Temperature

Winter kills in the shallow waters of Chesapeake Bay suggest that common had reached its limit of temperature tolerance there (Gal lagher and Wells 1969). Cain (1975) reported that water temperature was the most **i mportant** factor stimulating gametogenesis. He also stated that the pl anktoni c existence of larvae is greatly extended by low temperature.

Salinity

Common rangia are concentrated in areas where salinity seldom exceeds 18 ppt (Maury 1920; Pulley 1952; Parker 1956, 1960; Moore 1961; Parker 1966; Odum 1967; Godcharles and Jaap 1973; Hoese 1973; Swingle and Bland 1974). Tarver and Dugas (1973) reported a negative correlation (r = 0.71) between density of clams and salinity and a positive correlation (r = 0.81) between clam height and salinity (0 to 6 ppt). Godcharles and Jaap (1973) found a

greater number of size classes and larger clams at low salinities (0 to 2 ppt) than at higher ones in Florida and suggested that this range was optimal.

Compon rangia have developed physiological responses to the frequent and sudden salinity changes present in many Common rangia is estuaries. osnoconformer at salinities greater than 10 ppt, and an osmoregulator at lower salinities (Bedford and Anderson 1972a,b; Otto and Pierce 1981a,b). A acids (including number of ani no glycine, gl utami c alanine. aspartic) are concentrated at hi gh salinities suggesting that an amino acid pool is used for osnoregulation (Simpson et al. 1959; Allen and Awapara 1960; Allen 1961; Anderson and Bedford 1973; Anderson 1975).

Temperature and Salinity

Cain (1972, 1973, 1974) tested the combined effects of temperature (8 to 32°C) and salinity (0 to 20 ppt) on embryos and larvae of common rangia. Embryos failed to develop at 0 ppt salinity. The optimum conditions for embryos were temperatures of 18 to 29°C and salinities of 6 to 10 ppt.

Larvae survi ved all at temperature combinations of salinity tested (except at 0 ppt). They tolerate temperatures of 8 to 32°C and salinities of 2 to 20 ppt. of larvae was best at high salinity (10 to 20 ppt) and high temperature (20 to 32°C). Straight-hinged larvae were found to be more tolerant than embryos extremes of temperature salinity.

Oxygen

Common rangia can withstand anoxic conditions as reported by Chen and Awapara (1969) in studies of glycolysis; however, rangia are intolerant of exposure to air (Olsen 1976b).

Substrate

Common rangia are found in a wide range of soft substrates in northern Gulf of Mexico. Tenore et al. (1968), who studied the effects of clay, silt, and sand substrates on the common rangia, found clay and silt to be unfavorable, whereas Cain (1975)commonly found class in silty-clay Parker (1966) found clans sedinents. on sand, silt, and clay sediments where these constituents did not exceed 80, 30, and 65%, respectively. Few clans were collected from hard sand or clay bottoms in Louisiana (Tarver 1972) or in Alabama (Swingle and Bland 1974). In **Loui si ana**, the numbers of common rangia were highest in a mixture of sand, mıd. and vegetation (Tarver 1972), whereas in Alabam, populations lived in compacted sandyclay areas (Swingle and Bland 1974). Florida, common rangi a In collected from soft mud (Godcharles and Jaap 1973; Woodburn 1962), but in Georgia, clams were found in mud or soft mud-sand combinations (Godwin 1968).

The importance of organic matter in the sediment to common rangia is not clear. Fairbanks (1963), who found the largest densities of rangia in sediments in hi ghl y organi c Pontchartrain, Loui si ana, suggested the large amounts of associated bacteria helped to attract and support High organic content in sediments was also favorable for rangia in Vermilion Bay, Louisiana (Gooch However, no correlation existed between the abundance of common rangia and the percentage of organic matter in the sediment at levels below 10% (Hoese Few clams were found in sediments with nore than 10% organic natter in Louisiana (Hoese 1973) and Alabama (Swingle and Bland 1974). Mortality of rangia can result from shell erosion, which can be accelerated in highly aerated sediments in which carbonic acids are released (Tarver and Dugas 1973).

The substrate of some coastal waters is mainly shells which are often dredged commercially. For example, the common rangia makes up much of the hard substrate of Lake Pontchartrain in Louisiana. The effects of shell dredging on the substrate and benthos are too complex and controversial to discuss in this profile. See Dugas et al. (1974), Taylor (1978), Sikora et al. (1981), and Sikora and Sikora (1982).

Depth

The highest concentration of clams along the gulf coast has been associated with shallow water areas less than 6 m deep (Tarver 1972; Hoese 1973; Godcharles and Jaap 1973; Tarver and Dugas 1973; Dugas et al. 1974). Tarver and Dugas (1973) observed a general decrease in density as depth increased from 2.5 to 4.6 m

Effects of Pollution

known to Common rangi a are concentrate chemicals such as kepone. Lunsford (1981) reported that peak kepone levels in common rangia during in the James River Estuary, were related to increased netabolism and feeding rate. The concentration of kepone was 2 to 4 times greater in than in the water column rangi a (Lunsford and Blem 1982). The key factors affecting kepone uptake were water temperature, dissolved oxygen lipid index of clam concentration. tissue, turbidity, kepone concentration in the water. and the duration of exposure (Lunsford and Blem 1982). Kepone is adsorbed by particulate matter, which enhances its uptake by filter feeders such as common rangia. Uptake of oil related products such as benzopyrene, naphthalenes, and various aromatic hydrocarbons has also been reported (Cox 1974; Neff et al. 1976). All of these compounds were accumulated primarily in the viscera and fat bodies of clams under direct exposure and most were readily released when clams were

returned to clean water. Low levels of these contaminants, however, were retained by the clans in each case.

The effects of low concentrations of contaminants on common rangia are not known.



LITERATURE CITED

- Abbott, R. T. 1954. Anerican seashells. Van Nostrand, New York. 541 pp.
- Allen, K. 1961. The effect of salinity on the anino acid concentration in Rangia cuneata (Pelecypoda). Biol. Bull. (Woods Hole) 121:419-424.
- Allen, K., and J. Awapara. 1960.

 Metabolism of sulfur amino acids
 in Mytilus edulis and Rangia
 cuneata. Biol. Bull. (Woods Hole)
 118:173-182.
- Anderson, J. W 1975. The uptake and incorporation of glycine by the gills of Rangia cumeata (Mollusca: Bivalvia) in response to variations in salinity and sodium Pages 239-258 in F.J. Vernbera, ed. Physiological ecology of estuarine organisms. University of South Carolina Press, Columbia.
- Anderson, J. W, and W B. Bedford.

 1973. The physiological responses of the estuarine clam <u>Rangia</u>

 <u>cuneata</u> (Gray), to salinity. II.

 Uptake of glycine. Biol. Bull.

 (Woods Hole) 144:229-247.
- Andrews, J. 1971. Sea shells of the Texas coast. University of Texas Press, Austin. 298 pp.
- Andrews, J. 1981. Texas shells: a field guide. University of Texas Press, Austin. 175 pp.
- Arndt, R. H. 1976. The shell dredging industry of the gulf coast region. Pages 13-48 in A. Bouma, ed. Shell dredging-and its influence

- on gulf coast environments. Gulf Publishing Co., Houston, Tex.
- Bedford, W B., and J. W Anderson.

 1972a. The physiological response
 of the estuarine clam Rangia
 cuneata (Gray). I. Osmoregular
 tion. Physiol. Zool. 45:255-260.
- Bedford, W B., and J. W Anderson.
 1972b. Adaptive mechanisms of
 the estuarine bivalve, Rangia
 cuneata, to a salinity stressed
 environment. Am Zool. 12:721.
 (Abstr.)
- Bedinger, C. A., Jr. 1974. Seasonal changes in condition and biochemical consituents of the brackish water clam Rangia cumeata (Gray), 1831. Ph. D. Dissertation.

 Texas A&M University, College Station. 179 pp.
- Beyers, R. J., and R. W Warwick.

 1968. The production of carbon dioxide by Rangia cuneata.

 Contrib. Mar. Sci. 13:45-50.
- Cain, T. D. 1972. The reproductive cycle and larval tolerances of Rangia Cuneata in the James River, Virginia. Ph.D. Dissertation. University of Virginia, Charlottesville. 250 pp.
- Cain, T. D. 1973. The combined effects of temperature and salinity on embryos and larvae of the clam Rangia cumeata. Mar. Biol. 21:1-6.
- Cain, T. D. 1974. Combined effects of changes in temperature and

- salinity on early stages of Rangia cuneata. Va. J. Sci. 25: 30-31.
- Cain, T. D. 1975. Reproduction and recruitment of the brackish water clam Rangia cuneata in the James River, Virginia. U.S. Natl. Mar. Fish. Serv. Fish. Bull. 73:412-430.
- Chanley, P. 1965. Larval development of the brackish water mactrid clam Rangia cuneata. Chesapeake Sci. 6:209-213.
- Chen, C., and J. Awapara. 1969.

 Effects of oxygen on the endproducts of glycolysis in Rangia
 cuneata. Comp. Biochem Physiol.

 31:395-401.
- Christms, J. Y. 1973. Cooperative Gulf of Mexico estuarine inventory and study. Mississippi Gulf Coast Res. Lab., Ocean Springs.
- Conrad, T. A. 1840. On the Silurian system with a table of the strata and characteristic fossils:

 observations on the genus Gnathodon with description of a new species. Am J. Sci. 38:92-93.
- Copeland, B. J., K. R. Tenore, and D. B. Horton. 1974. Oligohaline regime. Pages 315-35 in H. T. Odum, B. J. Copeland, and E. A. McMahan, eds. Coastal ecological systems of the U.S., Vol. 2. The Conservation Foundation, Washington, D.C.
- Cox, B. A. **1974.** Responses of the marine crustaceans Mysi dopsis Bowman, Penaeus aztecus almyra Penaeus Ives, and setiferus (Linn.) to petroleum hydrocarbons. Ph. D. Dissertation. Texas A&M University, College Station. pp.
- Dall, W H. 1894. Monograph of the genus Gnathodon noulins). Proc U.S. Natl. Mis. 17:89-106.

- Parnell, R. M 1958. Food habits of fishes and larger invertebrates of Lake Pontchartrain, Louisiana, an estuarine community. Publ. Inst. Mar. Sci. Univ. Tex. 5:353-416.
- Darnell, R. M 1961. Trophic spectrum of an estuarine community based on studies of Lake Pontchartrain, Louisiana. Ecology 42:553-568.
- Dugas, R. J., J. W Tarver, and L. S. Nutwell. 1974. The nollusk communities of Lakes Pontchartrain and Maurepas, Louisiana. La. Wildl. Fish. Comm Tech. Bull. No. 10. 13 pp.
- Fairbanks, L. D. 1963. Biodenographic studies of the clam Rangia cuneata Gray. Tulane Stud. Zool. 10:3-47.
- Fotheringham, N., and S. Brunenneister. 1975. Common marine invertebrates of the northwest gulf coast. Gulf Publishing Co., Houston, Tex.
- Gallagher, J. L., and H. W Wells. 1969. Northern range extension and winter nortality of Rangia cuneata. Nautilus 83: 22-25.
- Godcharles, M. F., and W. C. Jaap.
 1973. Exploratory clam survey of
 Florida nearshore and estuarine
 waters with connercial hydraulic
 dredging gear. Fla. Dep. Nat.
 Resour. Mar. Res. Lab. Prof. Pap.
 Ser. No. 21. 77 pp.
- Godwin, WF. 1968. The distribution and density of the brackish water clam Rangia cuneata in the Altamha River, Georgia. Ga. Fish Gane Comm, Mar. Fish. Div. Contrib. Ser. No. 5:1-10.
- Gooch, D. M. 1971. A study of Rangia cuneata Gray, in Vernilion Bay, Louisiana. M.S. Thesis. University of Southwestern Louisiana, Lafayette. 48 pp.
- Gunter, G., and W E. Shell, Jr. 1958. A study of an estuarine area with

- water-level control in the Louisiana marsh. Proc. La. Acad. Sci. 21:5-34.
- Harnon, B. G. 1962. Mollusk as food of lesser scaup along the Louisiana coast. Trans. N. Am Wildl. Conf. 27:132-138.
- Hoese, H. D. 1973. Abundance of the low salinity clam Rangia cuneata in southwestern Louisiana. Proc.
 Natl. Shellfish. Assoc.
 63:99-106.
- Hopkins, S. H. 1970. Studies on the brackish water clams of the genus Rangia in Texas. Proc. Natl. Shellfish. Assoc. 60:5-6.
- Hopkins, S. H., and J. D. Andrews.

 1970. Rangia cuneata on the east thousand mile range extension or resurgence? Science 167:868-869.
- Hopkins, S. H., J. W Anderson, and K. Horvath. 1973. The brackish water clam Rangia cuneata as indicator of ecological effects of salinity changes in coastal waters. U.S. Army Engineer Waterways Exp. Stn., Vicksburg, Miss. Contract Rep. No. DACW39-71-C-0007.
- Ladd, H. S. 1951. Brackish-water and marine assemblages of the Texas coast with special reference to mollusks. Publ. Inst. Mar. Sci. Univ. Texas. 2:12-164.
- Louisiana Wildlife and Fisheries Commission. 1968. The history and regulation of the shell dredging industry in Louisiana. La. Wildl. Fish Comm 32 pp.
- Lunsford, C. A. 1981. Kepone distribution in the water column of the Janes River Estuary 1976-78.

 Pestic. Monit. J. 14:119-124.

- Lunsford, C.A., and C. R. Blem 1982.

 Annual cycle of Kepone residue and lipid content of the estuarine clam, Rangia cuneata. Estuaries 5:121-130.
- Maury, C. J. 1920. Recent mollusks of the Gulf of Mexico and Pleistocene and Pliocene species from the Gulf States. Bull. Am Paleontol. 8:1-115.
- McIntire, W G. 1958. Prehistoric Indian settlements of the changing Mississippi River Delta. La. State Univ. Coastal Stud. Ser. 1:1-128.
- Moore, D. R. 1961. The marine and brackish water nollusca of the state of Mssissippi. Gulf Res. Rep. 1:1-58.
- Neff, J. M, B. A. Cox, D. Dixit, and J. W Anderson. 1976. Accumulation and release of petroleum derived aromatic hydrocarbons by four species of marine animals. Mar. Biol. 38:279~298.
- North Carolina Bureau of Sport Fisheries and Wildlife, North Carolina Wildlife Resources Comission. and Virginia Commission of Game and Inland Fisheries. 1965. Bay-Currituck Sound data report. Vol. 1. 84 pp.
- Odum, H. T. 1967. Biological circuits and the marine systems of Texas.

 Pages 99-157 in T. A. Olsen and F.

 J. Burgess, eds. Pollution and marine ecology. John Wiley and Sons, New York.
- Odum, H. T., and B. J. Copeland. 1969.

 A functional classification of the coastal ecological systems. Pages 9-86 in H. T. Odum, B. J. Copeland, and E. A. McMahan, eds. Coastal ecological systems of the

- U. S. Rep. Fed. Water Pollut. Control Admin., Washington, D. C.
- O'Heeron, M K. 1966. Some aspects of the ecology of <u>Rangia</u> <u>cuneata</u> (Gray). M.S. Thesis. Texas A&M University, College Station. 71 pp.
- Olsen, L. A. 1972. Comparative functional morphology of feeding mechanisms in Rangia cuneata (Gray) and Polymesoda caroliniana (Bosc). Proc. Natl. Shellfish. Assoc. 63:4. (Abstr.)
- Olsen, L. A. 1973. Food and feeding in relation to the ecology of two estuarine clams, Rangin e a t a (Gray) and Polymesoda caroliniana (BOSC). M.S. Thesis. Florida State University, Tallahassee. 102 pp.
- Olsen, L. A. 1976a. Ingested material in two species of estuarine bivalves: kangia cuneata (Gray) and Polymesoda caroliniana (Bosc).

 Proc. Natl. Shellfish. Assoc.
 66:103-104. (Abstr.)
- Olsen. L. A. 1976b. Reproductive cycles of Polynesoda caroliniana (BOSC) and Rangia cuneata (Gray) with aspects of desiccation in the adults and fertilization and early larval stages in Polynesoda Caroliniana. Ph. D. Dissertation. Florida State University, Tallahassee. 116 pp.
- Otto. J.. and S. K. Pierce. 1981a.

 'Water balance systems of Rangia cuneata: ionic and anino acid regulation in changing salinities.

 Mar. Biol. 61:185-192.
- Otto, J., and S. K. Pierce. 1981b. An interaction of extra- and intracellular osmoregulatory mechanisms in the bivalve mollusc Rangia cumeata. Mar. Biol. 61:192-198.
- Parker, J. C. 1966. Bottom fauna study -- distribution and relative

- abundance of Bangia cuneatas. Fish Wildl. Serv. Bur. Conner. Fish. Circ. 246:35-36.
- Parker, R. H. 1955. Changes in the invertebrate fauna, apparently attributable to salinity changes, in the bays of central Texas. J. Paleontol. 29:193-211.
- Parker, R. H. 1956. Macroinvertebrate assemblages as indicators of sedimentary environments in east Mississippi delta region. Am Assoc. Petrol. Geol. Bull. 40: 295-376.
- Parker, R. H. 1959. Mcroinvertebrate assemblages of central Texas coastal bays and Laguna Madre. Am Assoc. Petrol. Geol. Bull. 43: 2100-2166.
- Parker, R. H. 1960. Ecology and distributional patterns of marine macro-invertebrates, northern Gulf of Mexico. Pages 302-337 in F. P. Shepard, ed. Recent sediments of northwest Gulf of Mexico. Am Assoc. Petrol. Geol. Bull. Tulsa, Okla.
- Pfitzenneyer, H. T., and K. G. Drobeck.

 1964. The occurrence of the brackish water clam Rangia cumeata, in the Potonac River,

 Maryland. Chesapeake Sci.

 5:209-215.
- Pulley, T. E. 1952. An illustrated check list of marine nollusks of Texas. Tex. J. Sci. 4:167-199.
- Renane A., and C. Schlieper. 1971. Biology of brackish water. John Wiley and Sons, New York. 372 pp.
- Richards H. G. 1939. Marine Pleistocene of the gulf coastal plain: Alabana, Mississippi and Louisiana. Am Assoc. Petrol. Geol. Bull. 50:297-316.
- Rogers, P., and A. Garcia-Cubas. 1981. Evolution gonadica a nivel

- histologico de <u>Rangia</u> <u>cumeata</u> (Gray, 1831) de la Laguna Pon, Campeche, Mexico (Mollusca: Bivalvia). Am Inst. Cienc. del Mr. Linnol., Univ. Nat. Auton, Mexico. 8:1-20.
- Ruiz, H. E. 1975. Estudio ecologico preliminar de las almegas comerciales del sistem lagunar de Terminos, Campeche, <u>Rangia cumeata</u> (Gray, 1831). Tesis professional, Univ. Nat. Auton, Mexico, 80 pp. (cited in Rogers and Garcia-Cubas 1981).
- Sikora, W B., J. P. Sikora, and A. McK. Prior. 1981. Environmental effects of hydraulic dredging for clam shells in Lake Pontchartrain, Louisiana. Publ. No. LSU-CEL-81-18. U.S. Army Corps of Engineers, New Orleans District. Contract Rep. No. DACW29-79-C-0099. 140 pp.
- Sikora, W.B., and J. P. Sikora. 1982.

 Ecological characterization of the benthic community of Lake Pontchartrain, Louisiana. Publ. No. LSU-CEL-82-05. U.S. Army Corps of Engineers, New Orleans District. Contract Rep. No. DACW29-79-C-0099. 214 pp.
- Simpson, J. W, K. Allen, and J. Awapara. 1959. Free amino acids in some aquatic invertebrates. Biol Bull. (Woods Hole) 117:-371-381.
- Singley, J. A. 1893. Contributions to the natural history of Texas. Part I. Texas nollusca. Annu. Rep. Geol. Sur. Tex. 4:297-343.
- Suttkus, R. D., R. M Darnell, and J. H. Darnell. 1954. Biological study of Lake Pontchartrain. (annual report 1953-54). Tulane University, New Orleans, La. 59 pp.
- Swingle, H. A., and D. G. Bland. 1974. Distribution of the estuarine clam

- Rangia cuneata Gray in coastal waters of Alabama. Ala. Mar. Resour. Bull. 10:9-16.
- Tarver, J. W 1972. Occurrence, distribution and density of Rangia cuneata in Lakes Pontchartrain and Murepas, Louisiana. La. Wildl. Fish. Comm Tech. Bull. No. 1. 8
- Tarver, J. W, and R. J. Dugas. 1973.

 A study of the clam Rangia cuneata, in Lake Pontchartrain and Lake Maurepas, Louisiana. La. Wildl. Fish. Comm Tech. Bull. No. 5. 97 Pp.
- Taylor, J. L. 1978. Evaluation of dredging and open water disposal on benthic environments: Intracoastal Waterway -- Apalachi col a Florida to Lake Bay, Borgne, Ľoui si ana. **Contract** Report to U.S. Army Corps of Engi neers, Mobile District. Mbile, Ala. 51 **pp**
- Tenore, K. R., D. B. Horton, and T. W
 Duke. 1968. Effects of bottom
 substrate on the brackish water
 bivalve Rangia cuneata. Chesapeake
 Sci. 9:238-248.
- U.S. Department of Commerce. 1971. Fishery statistics of the United States 1968. U.S. Gov. Print. Off., Washington, D.C. Dig. 62. 189 pp.
- Wass, M, and D. Haven. 1970. Marsh clams believed potential food supply. Bull. Va. Inst. Mar. Sci. 2:1.
- Wells, H W 1961. The fauna of oyster beds, with special reference to the salinity factor. Ecol. Monogr. 31:239-266.
- Wolfe, D. A., and E. N. Petteway.

 1968. Growth of Rangia cuneata
 Gray. Chesapeake Sci. 9: 99-102.

Woodburn, K. D. 1962. Clans and vicinity. Fla. Board Conserv. oysters in Charlotte County and Mar. Lab. (FBCML) No. 62. 29 pp.

50272 -101

REPORT DOCUMENTATION 1. REPORT NO. PAGE Biological Report 82(11.31)*	3. Recipient's Accession No.		
Species Profiles: Life Histories and Environmental Requirements of Coastal Fishes and Invertebrates (Gulf of Mexico) Common	5. Report Date April 1985 6.		
Ranqia 7. Author(s) Mark W LaSalle and Armando A. de la Cruz	8. Performing Organization Rept. No		
5. Performing Organization Name and Address Department of Biological Sciences	10. Project/Task/Work Unit No.		
P. O. Drawer GY Mississippi State University Mississippi State, M5 39762	11. Contract(C) or Grant(G) No. (C)		
12. Sponsoring Organization Name and Address	—(G)		
National Coastal Ecosystems Team Fish and Wildlife Service U.S. Department of the Interior P.O. Box 631	13. Type of Report & Period Covered		
Washington, DC 20240 Vicksburg, MS 39180	14.		
TS. Supplementary Notes			

*U.S. Army Corps of Engineers Report No. TR EL-82-4

IS. Abstract (Limit: 200 words)

Species profiles are literature summaries of the taxonomy, morphology, range, life history, and environmental requirements of coastal aquatic species. They are designed to assist in environmental impact assessment. The common rangia (Rangia cumeata) is a common inhabitant of shallow, low salinity (zero to 18 ppt) estuaries along the northern Gulf of Mexico. The population density of rangia may exceed 1000 clams/mt. Rangia spawn between March and November, following a sudden rise or fall of salinity of 5 to 10 ppt. Juvenile clams develop rapidly, settling after about 7 days. Juveniles tolerate salinity and temperature extremes of 2 to 20 ppt and 8 to 32 "C. The growth rate of clams ranges from zero to 20 mm per year depending on conditions. Clams may live 15 years or more, attaining a maximum length of about 94 mm Rangia are found in a wide range of substrate from sand to soft mud. Rangia are filter feeders, ingesting large amounts of detritus and phytoplankton, and are the prey of a large number of fish, crustaceans, mollusks, and ducks. Deposits of fossil shell naterial are dredged for a number of industrial purposes.

7. Document Analysis . Descriptors

Estuaries Clans **Dredging**

b. Identifiers/Open-Ended Terms

c. COSATI Field/Group

Common rangia Rangia cuneata Salinity requirements Spawning habits

Life history Trophic ecology Population density

L Availability Statement 19. Security Class (This Report) 21. No. of Pages Unclassified Unlimited 16 20. Security Class (This Page) 22. Price

ANSI-Z39.18)

OPTIONAL FORM 272 (4-77) (Formerly NTIS-35) Department of Commerce

REGION 1

Regional Director
U.S. Fish and Wildlife Service
Lloyd Five Hundred Building, Suite 1692
500 N.E. Multnomah Street
Portland, Oregon 97232

REGION 4

Regional Director U.S. Fish and Wildlife Service Richard B. Russell Building 75 Spring Street, S.W. Atlanta, Georgia 30303

REGION 2

Regional Director
U.S. Fish and Wildlife Service
P.O. Box 1306
Albuquerque, New Mexico 87 103

REGION 5

Regional Director U.S. Fish and Wildlife Service One Gateway Center Newton Corner, Massachusetts 02158

REGION 7

Regional Director U.S. Fish and Wildlife Service 1011E. Tudor Road Anchorage, Alaska 99503

REGION 3

Regional Director U.S. Fish and Wildlife Service Federal Building, Fort Snelling Twin Cities, Minnesota 55 111

REGION 6

Regional Director U.S. Fish and Wildlife Service P.O. Box 25486 Denver Federal Center Denver. Colorado 80225





As the Nation's principal conservation agency, the Department of the Interior has responsibility for most of our nationally owned public lands and natural resources. This includes fostering the wisest use of our land and water resources, protecting our fish and wildlife, preserving theenvironmental and cultural values of our national parks and historical places, and providing for the enjoyment of life through outdoor recreation. The Department assesses our energy and mineral resources and works to assure that their development is in the best interests of all our people. The Department also has a major responsibility for American Indian reservation communities and for people who live in island territories under U.S. abministration.